

CANNON BEACH COMMUNITY DEVELOPMENT

163 E. GOWER ST.
PO BOX 368
CANNON BEACH, OR 97110

MEMORANDUM

RE: Tree Removal Permit 2364 S. Hemlock St., Taxlot 51031AA05402

July 20, 2023

A tree removal permit authorizing the removal of one Sitka Spruce that had been determined to be dead.

The application was submitted with a Tree Hazard Evaluation Form prepared by an ISA Certified Arborist as required by CBMC 17.70.030.

This removal application meets the criteria of CMBC 17.70.020(C) Permit Issuance - Criteria which states:

C. Removal of a dead tree.

Replacement of the removed trees is required as per CBMC 17.70.040(B)(2) Tree Replacement Policy which states:

The basic standard is that four trees should be maintained on a five thousand square foot lot. For larger lots the standard will be applied on a proportional basis, e.g., a seven thousand five hundred square foot lot would require maintenance of six trees. This standard is to be implemented as follows:

- 2. Tree removal not in conjunction with construction:
 - a. If after tree removal the site maintains the standard of at least four trees per five thousand square feet, no replacement is required.
 - b. If after tree removal the site maintains the standard of at least four trees per five thousand square feet, the replanting of trees on a one-for-one basis may be required.
 - c. A minimum density of less than four trees per five thousand square feet may be permitted where it is found that the remaining trees provide sufficient cover, immature trees (those less than six inches diameter) will mature to provide adequate cover, or there are no reasonable locations for new trees.

Approved trees to be used for replanting are:


- Sitka spruce
- Western hemlock
- Douglas fir
- Western red cedar

- Red alder
- Mountain ash
- Big leaf maple
- Vine maple

This permit may be appealed to the Planning Commission by filing an appeal with the City Manager within 14 days of the date of this decision.

Sincerely,

Robert St. Clair Planner



City of Cannon Beach Tree Removal Application

Please fill out this form completely. Please type or print.

Applicant Name:	On behalf of TMCJ Pacific LLC	C - Terren	ce and Michelle Abrahams
Mailing Address: _	PO Box 863, CANNON BEACH	I, OR 971	10-9800
Phone: 425 283	2309	Email:	mich_chool@hotmail.com
Property Owner N	T140 (D 17) (O		
Mailing Address: _	PO Box 863, CANNON BEACH	H, OR 971	10-9800
Phone: 425 283	2309	Email:	mich_chool@hotmail.com
Property Location	2364 S Hemlock, CANNON I	BEACH	Map/Tax Lot Number: 51031AA05402

The city shall issue a tree removal permit if one of the following criteria is met. Please circle the letter of the criteria that applies.

These criteria require a Tree Removal Report from an International Society of Arboriculture (ISA) Certified Arborist:

- A. You are constructing a structure or development approved and allowed by pursuant to Cannon Beach Municipal Code 17.70.030, which involves any form of ground disturbance; including required vehicular and utility access. **SEE ATTACHMENT A Removing Trees Because of Construction.**
- B. Removal of a tree for the health and vigor of surrounding trees.

These criteria require an ISA Tree Hazard Evaluation Form prepared by an ISA Certified Arborist:

- C. The tree presents a safety hazard, where:
 - 1. The condition or location of the tree presents either a foreseeable danger to public safety, or a foreseeable danger of property damage to an existing structure; and,
 - 2. Such hazard or danger cannot reasonably be alleviated by pruning or treatment of the tree.
- D. The tree was damaged by storm, fire or other injury, which cannot be saved by pruning.

You must submit a tree removal permit with a reason if:

E. The tree is dead.

- F. Tree removal is necessary to provide solar access to a solar energy system where pruning will not provide adequate solar access:
 - 1. The city may require documentation that a device qualifies for Oregon Department of Energy Solar Tax Credit, or other incentive for installation of solar devices offered by a utility.
 - 2. No tree measuring more than 24 inches in diameter shall be removed for solar access.
- G. Tree removal is for landscaping purposes, subject to the following conditions:
 - 1. The tree cannot exceed 10 inches in diameter.
 - 2. A landscape plan for the affected area must be <u>submitted and approved</u> by the City.
 - 3. The landscape plan must incorporate replacement trees for the trees removed. The replacement trees must be at least six feet in height or have a two-inch caliper; and,
 - 4. The City shall inspect the property one year after the approval of the permit to insure the landscape plan has been implemented.

If your tree presents an immediate danger of collapse and if such potential collapse represents a clear and present hazard to persons or property, please contact the Community Development Director (CDD). If it is determined by the CDD that there is an immediate danger, then a tree removal permit is not required prior to tree removal. However, within seven days after the tree removal, the tree owner shall make application for an after-the-fact permit. Where a tree presents an immediate danger of collapse, a complete ISA Tree Hazard Evaluation Form prepared by a certified arborist is not required. Where a safety hazard exists, as defined by this subsection, the city may require the tree's removal. If the tree has not been removed after forty-eight hours, the city may remove the tree and charge the costs to the owner.

Attach a site plan showing the location and type of all trees on the property, including the trees to be removed. Indicate the location of replacement trees and the type. SEE ATTACHMENT B – Site Plan. Attach photos of the trees to be removed and mark the trees with ribbon.

Explain how the request meets one or more of the applicable criteria. Include the number and type of trees requested for removal. If appropriate, explain why pruning would not accomplish the same goal as tree removal.

Seeking to remove 1 dead tree of unknown type. The tree has not had any greenery for 2+ years, only moss is showing on the trunk and branches.

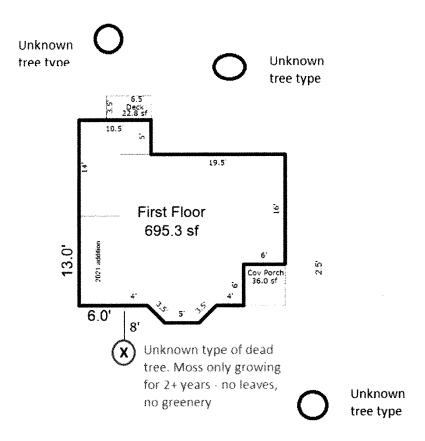
There are 5 trees in the front yard (facing Gulcana), and 2 trees in the back yard (facing S Hemlock) - and we don't know the type of trees. Only that this 1 particular tree appears dead.

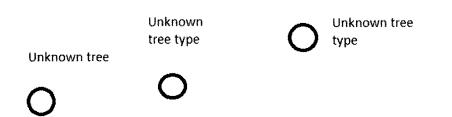
We are seeking to prune the remaining trees to ensure they stay healthy.

Application fee:	: \$50.00 for 1-4 t	rees; \$100 for 5 c	or more	trees
Note: The application fee s a n whether the removal request is a	onrefundable fee approved or de lie	e that is due upor d.	ı receipt	of application,
Applicant Signature	dine /		Date: _	June 27, 2023
If the applicant is other ban the act in their behalf.	owner, the owner	hereby grants pe	rmissio	n for the applicant to
Property Owner Signature:			Date:	
Please attach the name, address owners.	s, phone number a	and signature of	any addi	itional property
I understand, as property owner violated in any way. As property allows any duly authorized emplormit, for the purpose of follow-	owner, my signations of the City to	ture or an authori enter upon all p	ized app roperties	olicant's signature, s affected by this
************	*******	*******	******	*******
Date: Fee Paid: \$	Receipt N	Number:	Pern	mit #:
Application is:				
Approved		Denied		
5.6 16, 1166 1	topiaconnont one	red per Cannon E cy.		lunicipal Code City of Cannon Beach Finance Department
Approved with co	mments:			JUL - 6 2023
4				PAID
Robe Plan	ert St. Clair ner	Date: July 20), 2023	

Decisions on the issuance of a tree removal permit may be appealed to the Planning Commission in accordance with Section 17.88.140 a, of the Municipal Code.







A Photographic Guide to the Evaluation of Hazard Trees in Urban Areas TREE HAZARD EVALUATION FORM 2nd Edition

Site/Address: 2364 S. HEMLOOK CHUNN OSHCH	HAZARD HATING:	
Map/Location:		
Owner public private unknown other	Falura + Sea + Tarret = Hafarri	
	Potential of part Rating Rating	
ADDIST S SIGNATURE:	3 systematical and a second se	
and the second s		
TREE CHARACTERISTICS		
DICEA STOLENSIS		
Ties #:	Secretary or respective process and an anti-process of the control	
DBH:	The state of the s	
Grown Class: Didominant Dico-dominant Dintermediate Disappressed		
	overá.	
Pruning History: O crown cleaned C excessively thinned D topped D crown raised D pollarded D crown rad	uced [] flush cuts [] cabled/braced	
Special Value: Dapecimen O heritaga/historic D wildlife C unusual O street tree D screen O shade O indigenou	is III protected by gov. agency	
TREE HEALTH		
	Carbonist Carb	
Salvan Court Commit Cickonia Cosecutic Epicermics? Y H Growth obstructions	*	
and the second s		
Contract Con	**	
A CONTRACT OF THE PROPERTY OF		
NO. O CONTROL OF THE PROPERTY		
SITE CONDITIONS		
A Committee of the Comm	as mile	
	rês western	
The same of the sa		
The fight dispersion grows will be a finished and the first state of t	3 19 .	
The state appropriate was being surprised.		
	mail volume. Cidisease center. O history of fail.	
] traffic () adjacent veg. ()	
the second of the second from the second of		
Prevailing wind direction: Occurrence in stoward storms Consumer		
wa w		
TARGET		
Use Under Tree: Abuilding Offerting Ciraffic Opedestrian Cirecreation Clandscape Chardscape	Osmali features Outling thes	
Can target be moved? Y (A) Can use be restricted? Y (A)	PROSE 1 - 영화됐습니다 - 1 - 1 - 1 - 1 - 1	
Occupancy: Occoasional use O intermittent use Prequent use Occonstant use		

OT DEFECTS:	and the second s	ent V N D:		agginalpanyon (4 kiyu siisi isin 1944 nin manana arayi) in maliki (4 kiyo in noon nin nin marin marin kon kiri
pect root rot: 1(1)	Mushroom/conk/bracket presi	The second of the second	(") frag	
	oderate Dicw Underm	. % Bully	ess wounded: Y N When	The second secon
it pruned:		Potential for root failure:	O severe O moderate O low	
uncted root area: O severe	n vertical Cinature Cinonatur	al C set corrected Soft I	heaving: Y N	
AN:	Anots broken: Y	N Soil cracking:		
cay in plane of lean: Y N mpounding factors:			FORM REASING. TO DELAGAC	O Woodecapa Chisok
mpounding factors	sence of mointains defects and t	ate their severity (seeswere their	roderate, trick)	agrammani i minamani Shiri nakatawa ka
FECT	ROOT CROWN	TRUNK	SCAFFOLOS	BRANCHES
or take	enterproduction of the contract of the contrac		The state of the s	
A 28665	mentalenta anticologica de la constitución de la co	And the state of t		The state of the s
Some and stores	<u>Kanananan kanan kana</u>		nte angles activity and any analysis and angles of the processing statures of the subspace of	
Spie Machinents	proprietanie santite in entreproprieta de la description de la companya del la companya de la co		and the second s	and the state of t
3,000 58%	utan naanun erro, liistik <mark>alkaas</mark> en enemojalka liigi van troom et uu kerintas inteleksia ya ete liisen joikisisten ene			
Cossia and weigh	veitenen til skulption for det skulption och skulption och skulption skulption och sku			en e
SCK 21.202.72	contribute the first the deficiency of the contribute of the production and the contribute of the cont		a principal de la companya del la companya de la co	
in the state of th	ya kan kan kan madada ka ka ka kan mada kan mada ka ka			And the second s
	i ng ana ng panggang kanggang di kanggang na panggang panggang panggang panggang panggang panggang panggang panggang		and the second	COLUMN TO THE PROPERTY OF THE
7:31:437 SS 377	aller van de en		and the second s	energy in the second superior conservation of the second superior conservation of the second
and the second s	(CA) - And CONTENT - MAN - AND -	and control of the co	The state of the s	
and the state of t	Care seasoniside Checkers (in the reference supplier can popularity to the house of the contract of the contra			i primiti se eta primiti primiti de compresenta de la compresenta de compresenta de compresenta de compresenta Re
ONKS/FRISHTOOMS(\$/8/88)			· · · · · · · · · · · · · · · · · · ·	una periodica de la compania de la c
lestinging from			nany void provide consistent of the second and a second consistent consistent and a second consistency of the second consi	Annual Control of the
possiciacked park		and the second s	and the second s	and the state of t
esting hold/bee hive		and the second s	and the second s	and the second
readwoods 8494	discourse of the second			and confined the second and the second secon
Crarsitermatesiants	A CONTRACTOR OF THE PROPERTY O	and the second s	a and the second	nega presidente en alchare da bishañ menhanalan en
ankera/galla/burts		and the contract of the contra		and the second s
Providus failure			A CONTRACTOR OF THE PROPERTY O	na primario e e e e e e e e e e e e e e e e e e e
in a manufactor materiors at 1997, 1997	ve		Size of part 1 - <8" (15 3 - 18-30" Target rating 1 - occas	-medium, 3-high; 4-severe cm); 2 <8-18" (15-45 cm); (45-75 cm); 4 >> 30" (75 cm); ional use; 2 intermittent use int use; 4 constant use
Cable/Brace: Remove tree (*) N Effect on adjacem trees: Notification: Camer Cir	mariana (Company)	namening spines in the common and an extension of the common a	te canopy D crown reduce D n Inspect further: D root crown D Other:	estructure Dishape Disecay Diserist Dimonitri
COMMENTS			T I DENTIFIE	

CONSULTING ARBORIST.